Reinvigoration of the Christina Basin Clean Water Partnership

Gerald Kauffman
University of Delaware, Institute for Public Administration
Water Resources Agency
Newark, DE 19716
302-831-4929 jerryk@udel.edu
Draft November 12, 2008

Proposal

We propose to reinvigorate the Christina Basin Clean Water Partnership to meet our goals of restoring the waters of the Brandywine, Red Clay, White Clay, and Christina Creeks in Delaware and Pennsylvania to fishable, swimmable, and potable status by 2015. To do this, we recommend that the partnership:

- 1. Implement the Christina Basin Pollution Control Strategy in Delaware.
- 2. Employ a full time watershed governance structure.
- 3. Raise funds for restoration through sustainable watershed financing.
- 4. Develop a water quality trading bank.

Since 1994, the two States, the U. S. Environmental Protection Agency, and Delaware River Basin Commission and the Christina Basin Clean Water Partnership have been working together to restore interstate streams in the Christina Basin to Clean Water Act standards. The Christina Basin is one of only two watersheds in the entire Delaware River Basin that share the boundaries of more than one state. In 2006, the USEPA and the two states negotiated Total Maximum Daily Loads (TMDL) for impaired streams in the Christina Basin. In February 2008 at a legislative briefing in Kennett Square, the partnership announced the completion of a \$1 million grant as part of the USEPA Targeted Watershed Initiative as the No. 1 rated application out of 170 watersheds in the USA. Chester County, PA has developed watershed plans for the Brandywine, Red Clay, and White Clay. Delaware has completed a Pollution Control Strategy for its portion of the basin. Stream water quality is improving in the Christina Basin particularly for dissolved oxygen, phosphorus, and sediment while nitrogen is degrading and bacteria levels are too high. The economic value of the Christina Basin approaches \$270 million annually.

The Christina Basin Clean Water Partnership employs the following phased approach:

<u>Tasks</u>	<u>Milestones</u>
DDDC/HGEDA M 1' /' /D 11	1004 1006
DRBC/USEPA Mediation/Problem Assessment	1994 - 1996
GIS Watershed Characterization	1997 - 1998
Water Quality Monitoring/Implementation	1999 - 2000
TMDL Modeling/Implementation	2001 - 2003
TMDL Promulgation and Implementation	2004 - 2005
Targeted Watershed Grant Implementation	2004 - 2007
Implementation of Pollution Control Strategy	2008 - 2015
	DRBC/USEPA Mediation/Problem Assessment GIS Watershed Characterization Water Quality Monitoring/Implementation TMDL Modeling/Implementation TMDL Promulgation and Implementation Targeted Watershed Grant Implementation

Christina Basin

The Christina Basin has unique water supply, ecological, recreational, and historic attributes including:

- The recipient of a \$1 million Targeted Watershed Initiative Grant, the top ranked application in the USA out of 170 watersheds evaluated by the USEPA.
- One of only two interstate watersheds in the entire 13,000 sq mi Delaware River Basin.
- Watershed with the upper 2/3 in PA and the lower 1/3 is in DE with a small sliver in MD. The Christina River is the only stream in DE that flows through 3 states.
- Includes 4 watersheds the Brandywine, Red Clay, White Clay Creeks, and Christina River.
- Contains the White Clay Creek in DE and PA which is a National Wild and Scenic River designated by the President and Congress and is the only wild and scenic river in the USA designated on a watershed basis as opposed to a river segment basis.
- Have streams that are getting cleaner. Water quality is improving for dissolved oxygen, phosphorus and sediment but declining for nitrogen
- Provides 100 million gallons per day of drinking water for over half million people.
- Is the largest drinking water source in DE, providing water supply for 60% of Delaware's population.
- Has dozens of miles of high quality of cold water trout streams in PA and is the home of the only 6 trout streams in Delaware.
- Provides habitat for protected species: bald eagle, brook trout (state fish of PA), cerulean warbler, and bog turtle.
- Has water supply, ecological, and recreational value that approaches \$300 million annually.
- Has a growing ecotourism industry with canoe and kayak liveries along the Brandywine River.
- Within commuting distance of Wilmington, West Chester, and Philadelphia. The real estate industry designated the rolling Piedmont valleys as one of the top 10 markets in the USA.
- Stream valleys that are the inspiration for the Brandywine of art style popularized by Pyle and the Wyeth's.
- The site of the first permanent European settlement in the Delaware Valley in 1638 at the mouth of the Christina River at present day Wilmington.
- Historic rivers hosted the largest battle in War for Independence along the Brandywine and First State's only battle of the Revolution along Christina at Cooches Bridge during 1777 invasion of Delaware.

- Brandywine Valley Association formed the USA's first small watershed organization in 1945.
- Has the largest concentration of mushroom farms in USA at Hockessin, DE and Kennett Square, PA.
- Wilmington along Christina R. is largest U.S. banana port, importing 1 million tons per year.
- In 1802 DuPont mills along Brandywine with total hydropower head exceeding height of Niagara Falls.
- International headquarters of DuPont, Gore, Disney incorporated in Wilmington by DE banking laws.

Christina Basin Pollution Control Strategy

Although significant water quality improvements have been achieved over the past 15 years, significant impairments still remain from agricultural, urban/suburban and industrial runoff. Estimates of at least \$80 million will be needed over the next 10 years to achieve total water quality restoration from non-point pollutant sources. In order to build upon the current progress, the Christina Basin Partnership continues to pursue sources of long-term funding for Phase VII.

The University of Delaware Water Resources Agency presented the Christina Basin Clean Water Partnership's Policy Committee with some future scenarios in the basin for consideration to meet their goal of all waters being "clean" by 2015. The Partnership may continue their interstate collaboration through Memorandums of Understandings while continuing a broad application of best management practices to address the goal of achieving restored water quality by 2015.

Phase VII Implementation would involve development of a Scope of Work and additional funding. Focusing on five key areas of action:

- Stormwater
- Open Space
- Wastewater
- Agriculture
- Education

1. Stormwater

Stormwater best management practices for the Christina Basin include many actions that require a coordinated effort to engage local municipality participation in the Christina Basin CWS as well as the potential of expanding the role of non-government collaboration through numerous community groups. Examples of the types of projects considered include:

- Increasing urban tree canopy
- Design and implementation of stormwater BMPs in line with TMDLs
- Limiting addition of new impervious cover
- Advance Low Impact Development practices
- Creating consistency within stormwater ordinances
- Convene a Christina Basin group to review new development applications
- Implement a stormwater utility

• Retrofit stormwater BMPs

2. Open Space

Open Space tasks would include not only agency and non-profit actions, but private interests. Open space projects that enhance water quality and are conductive to passive water quality management practices include:

- Mapping an inventory existing open space areas
- Prioritization of high value water resource areas for protection
- Installation of vegetated buffers
- Requirements for open space management plans for community and Homeowners Associations
- Implementation of new stream restoration plans
- Acquisition of open space and easements
- Conservation programs for existing open space
- Reforestation of watersheds and headwaters

3. Wastewater

Wastewater best management practices would need to address complex regulatory, engineering and enforcement programs, along with municipal, utility and private sector coordination. The high costs of wastewater BMPs would require serious consideration to the establishment of a formal revenue generating mechanism that can handle the complex nature of wastewater related strategies. Targeted actions would include:

- Installation of performance standards, and conduct inspections and pump-outs of onsite wastewater treatment systems
- The elimination of cesspools and seepage pits
- Connection of onsite wastewater treatment systems to existing wastewater treatment plants.
- Elimination of combined sewer overflows
- Continued inspection, repair, and elimination of unpermitted discharges
- Remediation of contaminated waste sites

4. Agriculture

Agricultural best management practices currently being implemented should be continued. The existing programmatic and project institutional "know how" allows for effective and efficient on-site installation. Appropriate pre-and post monitoring would provide accurate records to be kept on the following practices:

- Nutrient management plans
- Cover crops
- Pasture stream fencing
- Grassed filter strips and buffers
- Grassed waterways
- Riparian forested buffers
- Pasture and hay planting

5. Education

Education and outreach efforts are essential for a broad range of practices that impact water quality through individual behavior. Individual efforts to improve water quality and conserve water resources can result accumulatively in a measurable improvement in a watershed's water quality plus, strengthen

popular support for water quality programs and policies. Education and outreach efforts that can enhance the efforts of the Christina Partnership include:

- Targeting individual behavior change through social marketing
- Highlighting alternative stormwater management practices (i.e. nutrient management plans for turf fields at education facilities)
- Encourage golf course managers to decrease nutrient application and stormwater runoff and erosion
- Educate pet owners on cleaning up pet waste
- Educate homeowners on residential stormwater BMPs
- Integrate education into state and local permitting processes
- Encourage corporate environmental stewardship programs
- Coordinate nonprofit organizations throughout the Basin
- Support water conservation to reduce nutrients leaving a site
- Provide education programs on lawn and garden BMPs

Watershed Governance

During 2009, we propose to reenergize and reinvigorate the Christina Basin Clean Water Partnership to restore the streams to fishable, swimmable, and potable status by 2015. Employ a full time watershed governance structure coordinated by the University of Delaware - Water Resources Agency in Delaware and the Chester County Conservation District/Chester County Water Resources Authority/Brandywine Valley Association in Pennsylvania. The UDWRA proposes to contribute \$50,000 annually to this effort for the next 6 years. Proposed watershed governance initiatives include:

- Bimonthly progress meetings in West Chester, PA and Newark, DE
- Quarterly progress reports from stakeholders on implementation of reforestation, restoration, agriculture conservation and pollution control projects.
- Stepped up public education and outreach program.
- Finalize interstate watershed restoration plan merging the DE Pollution Control Strategy and the Chester County watershed plans.
- Sign an interstate watershed MOU between Delaware and Pennsylvania.
- Hold a Christina Basin Caucus in 2009 for chief executives from over 60 municipal, county, and states governments in the Christina Basin.
- Fold the CBCWP into the structure of the Partnership for the Delaware Estuary

Watershed Financing

The economic value of the Christina Basin approaches \$270 million per year with net present benefits up to \$5.4 billion over 30 years. Significant investments are needed protect this invaluable resource.

Economic value of the Christina Basin.

Benefit	Present Value (\$ million/yr)	Net Present Value ($\$$ million) n = 30 yrs, i = 3%
Drinking Water Supply	36.1	744.0
Warm Water Fishery	6.2	127.3
Recreation (Boating)	6.6	135.3
Ecotourism (kayaking)	0.8	16.5
Trout Fishing	4.3	88.9
Motor Boating	10.5	217.1
Wetlands	10.0 to 38.1	206.9 to 784.9
Forest	159.7	3,290.1
Total	224.2 to 262.3	4,619.2 to 5,404.0

Obtain dedicated annual financing to fund watershed restoration projects. Dedicated financing is needed to replace the grant to grant approach that has worked reasonably well over the last 15 years but will not get us to the finish line in 6 years. The funds would be collected in a Christina Basin Fund and distributed to parties such as the CCCD, BVA, Brandywine Conservancy, Partnership for the Delaware Estuary, Delaware Nature Society, DNREC, PADEP and others who work to get projects in the ground. The annual goal could be \$1,000,000 or it could be more or less. All of these funding options have large regulatory, political, logistical concerns as Delaware has a county based form of government different from the Pennsylvania municipal based local government. The MS4 stormwater permit program is municipal based and TMDLs are watershed based. Types of innovative watershed financing options include:

- Water rate surcharge Assuming \$5/customer/year for 200,000 customers in the Christina Basin could raise \$1 million annually for source water protection.
- Water allocation fees Assuming \$0.03/1000 gal to be included in DRBC dockets and by States would raise \$1.1 million annually if water purveyors provide 100 mgd in Christina Basin.
- Stormwater utilities Wilmington is the first municipality in Delaware to adopt one and New Castle County, DE is considering a stormwater utility.
- Wastewater discharge fee small surcharge imposed as portion of the permit to be placed in the Christina Basin Fund.
- PA Water and Sewer Systems Assistance Act (\$400 million bond) voters to consider on Nov 4, 2008.
- Clean Water Act violation penalties

- Local corporations, foundations, and stakeholders
- Local government pooled fund Local governments would contribute their percentage (a
 few thousand per year) annually to the Christina Basin Fund and the CBCWP would
 implement the restoration projects as a way to meet their MS4 permit obligations.
 Townships and cities in Delaware and Pennsylvania would contribute into the Christina
 Basin Fund based on a combination of the following formulas:
- % of MS4 separate storm sewer area
- % of sediment TMDL allocation
- % of phosphorus TMDL allocation
- % of nitrogen TMDL allocation
- % of urban/suburban land
- % of agricultural land
- % of urban plus agricultural land

For instance, the following table compares the possible contributions from governments in the Red Clay Creek watershed based on the various formulae.

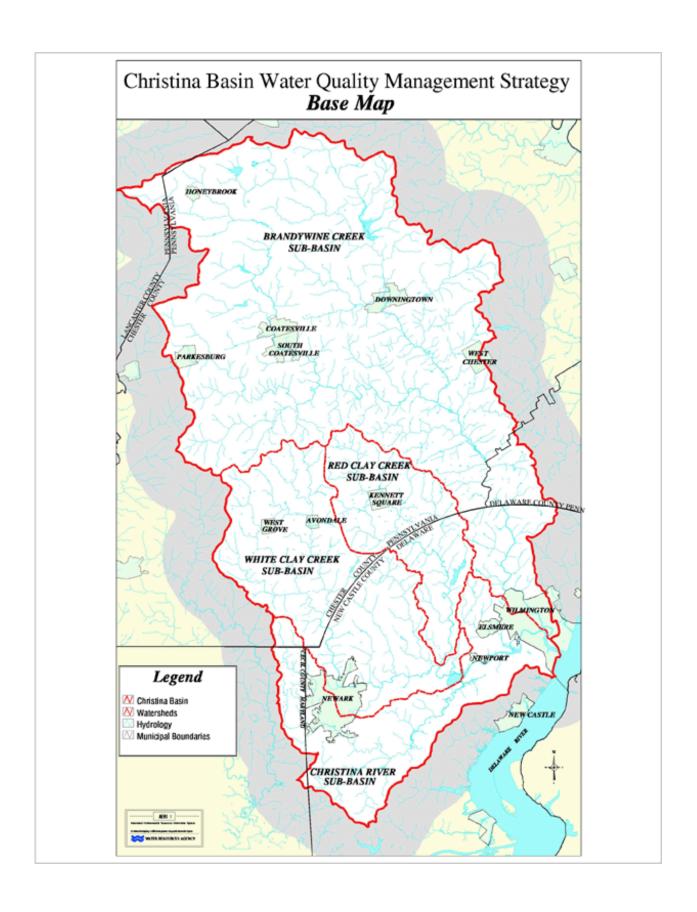
Funding Contribution as % of Red Clay Creek Watershed

Municipality	MS4 Separate Sewer	Sediment Allocation	Nitrogen Allocation	Phosphorus Allocation	% Urban	% Agriculture	% Urban + Agriculture
Pennsbury Twp	0.9%		1.3%	0.6%	1.4%	0.6%	1.0%
Kennett Square Boro	2.0%	4.0%	2.3%	1.2%	4.1%	1.3%	2.6%
New Garden Twp	10.5%	21.1%	12.4%	17.1%	5.4%	18.4%	12.2%
East Marlborough Twp	20.8%	41.8%	22.1%	8.2%	13.1%	34.7%	24.5%
Kennett Twp	26.0%	33.0%	31.9%	21.8%	22.4%	28.9%	25.8%
New Castle Co, DE	39.8%		30.0%	50.0%	53.5%	16.2%	33.9%

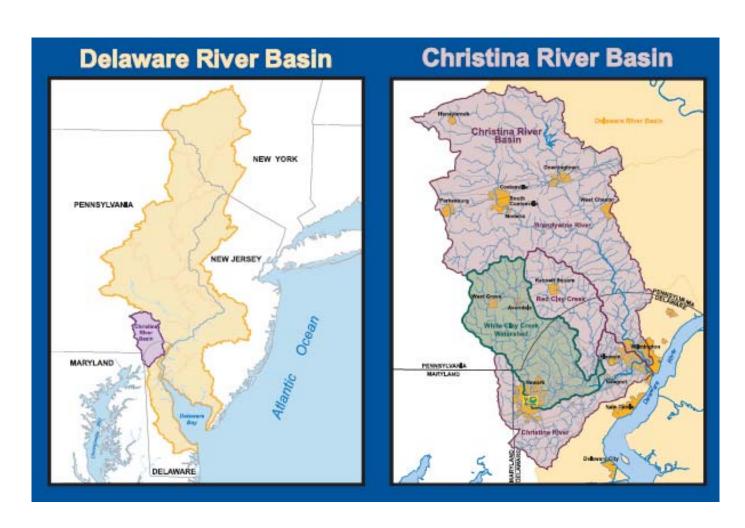
Water Quality Trading

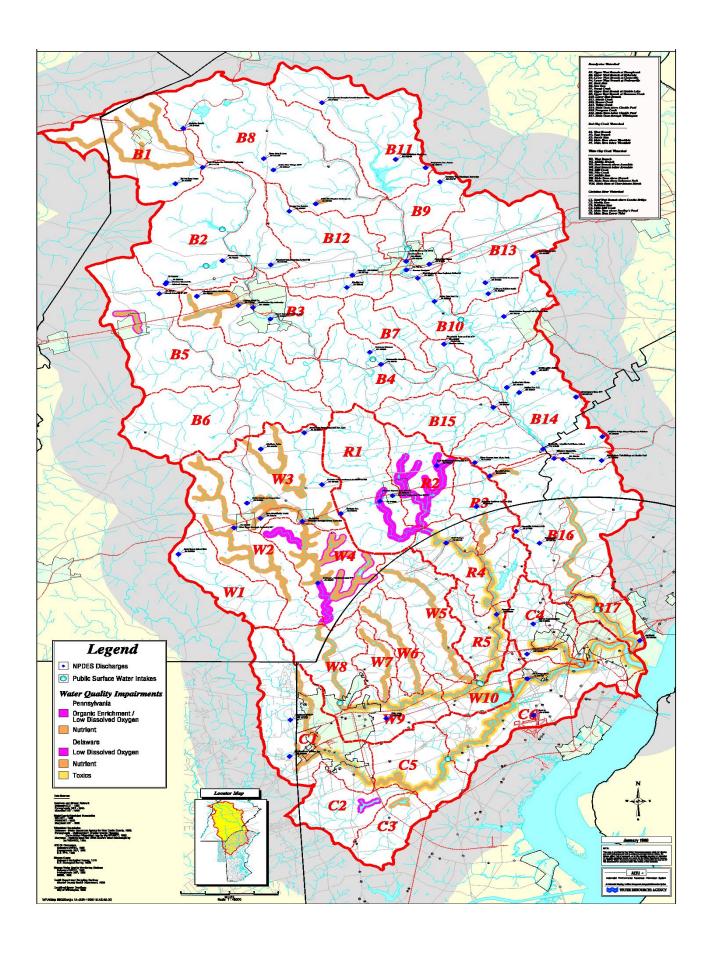
Establish a formal Christina Basin water quality trading bank whereby stakeholders may fund upstream improvements. Wilmington is participating with upstream farms in Chester County as part of their source water program. Governments may choose to fund improvements in other portions of the watershed in lieu of spending less cost effective funds on projects within the town.

The National Academy of Sciences recently released a report that recommended that the USEPA base stormwater discharge and wastewater permits on watershed boundaries instead of political boundaries. The revised watershed based permitting structure includes market based trading of credits among stormwater dischargers to achieve compliance. A pilot program is recommended that will allow the USEPA to work through the watershed based permitting approach. We recommend that the Christina Basin Clean Water Partnership become the USEPA pilot program for watershed based stormwater permitting.



GROUP	Christina Basin Clean Water Partnership
	Pennsylvania Department of Environmental Protection
Policy	Delaware Department of Natural Resources and Environmental Control
Committee	Delaware River Basin Commission
	U.S. Environmental Protection Agency, Region III
	Chester County Water Resources Authority, Pennsylvania
Local Co-	University of Delaware, Institute for Public Administration, Water Resources
Coordinators	Agency
	Chester County Conservation District, Pennsylvania
	Delaware Nature Society
	U.S. Department of Agriculture, Natural Resources Conservation Service
	U.S. Department of Interior, National Park Service
	U.S. Department of Interior, U.S. Geological Survey
	Chester County Board of Commissioners, Pennsylvania
Partners	New Castle County Executive and Dept. of Planning, Delaware
	New Castle Conservation District, Delaware
	Brandywine Valley and Red Clay Valley Associations
	White Clay Watershed Association
	Christina Conservancy





Christina Basin Clean Water Fartnership Awards Ceremony: A Celebration of Success February 29, 2008

Red Clay Room • Kennett Square, Pennsylvania

10:00 AM REGISTRATION

COFFEE, TEA, AND JUICE WILL BE SERVED

10:30 AM PROGRAM

MASTER OF CEREMONIES

ROBERT STRUBLE, EXECUTIVE DIRECTOR, BRANDYWINE VALLEY ASSOCIATION AND RED CLAY VALLEY ASSOCIATION

WELCOME AND INTRODUCTIONS

DELAWARE RIVER BASIN COMMISSION

ROBERT TUDOR, DEPUTY EXECUTIVE DIRECTOR

UNITED STATES ENVIRONMENTAL PROTECTION AGENCY, REGION III

JON CAPACASA, DIRECTOR, WATER PROTECTION DIVISION

RESULTS OF THE TARGETED WATERSHED GRANT

CHESTER COUNTY CONSERVATION DISTRICT

CHOTTY SPRENKLE, WATERSHED COORDINATOR/SPECIALIST

DELAWARE DEPARTMENT OF NATURAL RESOURCES AND ENVIRONMENTAL CONTROL

STEVE WILLIAMS, ECOLOGICAL RESTORATION COORDINATOR

DELAWARE NATURE SOCIETY

JOHN HARROD, BACKYARD HABITAT COORDINATOR

PRESENTATION OF AWARDS

U.S. REPRESENTATIVE MICHAEL CASTLE (DELAWARE)

DELAWARE AWARD RECIPIENTS:

NICK AND HUGO IMMEDIATO, THREE LITTLE BAKERS GOLF COURSE THE INDEPENDENCE SCHOOL MARY ANN CAPRIA

U.S. REPRESENTATIVE JAMES GERLACH (PENNSYLVANIA)

U.S. REPRESENTATIVE JOSEPH PITTS (PENNSYLVANIA)

PENNSYLVANIA AWARD RECIPIENTS:

JOSEPH AND DYANNE DELANEY
MATT BALMER, M. BALMER EXOTICS

THE LAFFEY FAMILY, GLENVILLE FARMS

FUTURE PLANS

PENNSYLVANIA DEPARTMENT OF ENVIRONMENTAL PROTECTION

CATHY CURRAN MYERS, DEPUTY SECRETARY

DELAWARE DEPARTMENT OF NATURAL RESOURCES AND ENVIRONMENTAL CONTROL

DAVID SMALL, DEPUTY SECRETARY

ADJOURN AND ACKNOWLEDGEMENTS

DELAWARE RIVER BASIN COMMISSION

ROBERT TUDOR, DEPUTY EXECUTIVE DIRECTOR

12:00 PM LUNCH

Hosted by the Christina Basin Clean Water Partnership

Brandywine Conservancy Brandywine Valley Association (BVA)

Chester County Conservation District (CCCD)

Chester County Planning Commission
Chester County Water Resources Authority (CCWRA)

mester County water Resources Authority (C

Christina Conservancy

City of Newark

City of Wilmington

Delaware Department of Natural Resources and Environmental Control (DNREC)

Delaware Nature Society

Delaware River Basin Commission (DRBC)

New Castle Conservation District (NCCD)

Pennsylvania Department of Conservation and Natural Resources (PA DCNR)

Pennsylvania Department of Environmental Protection (PA DEP)

Red Clay Valley Association (RCVA)

United States Department of Agriculture, Natural Resources Conservation District (USDA-NRCS)

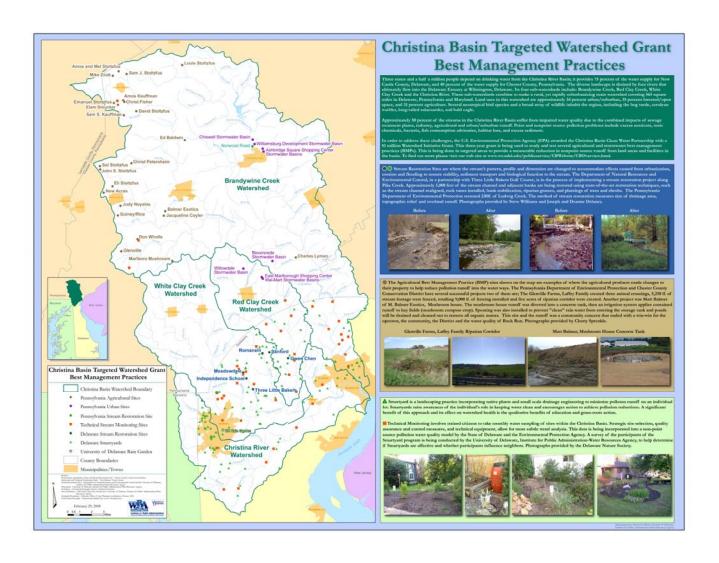
United States Environmental Protection Agency (USEPA)

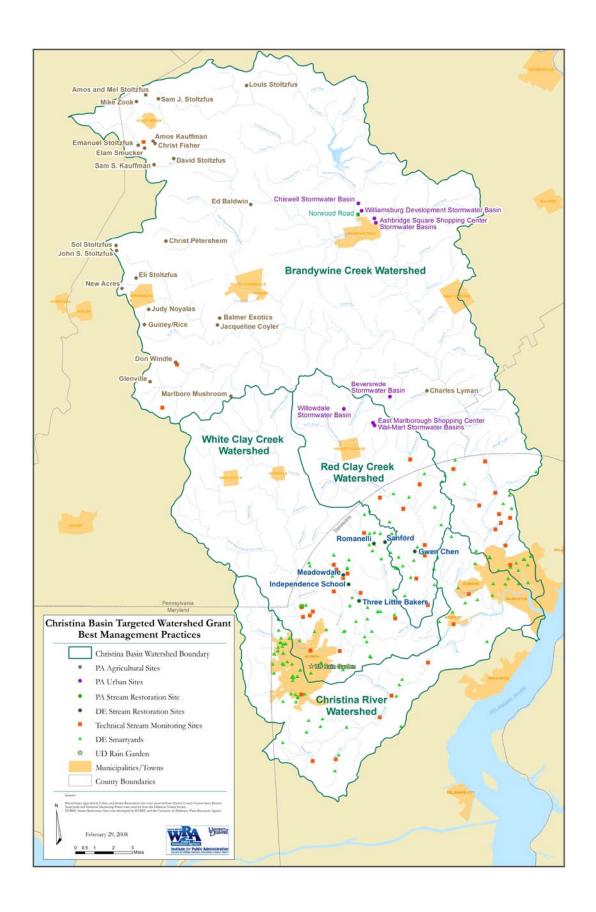
United States Geological Survey (USGS)

University of Delaware, Institute for Public Administration-Water Resources Agency (IPA-WRA)

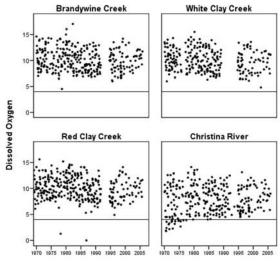
White Clay Creek Watershed Association

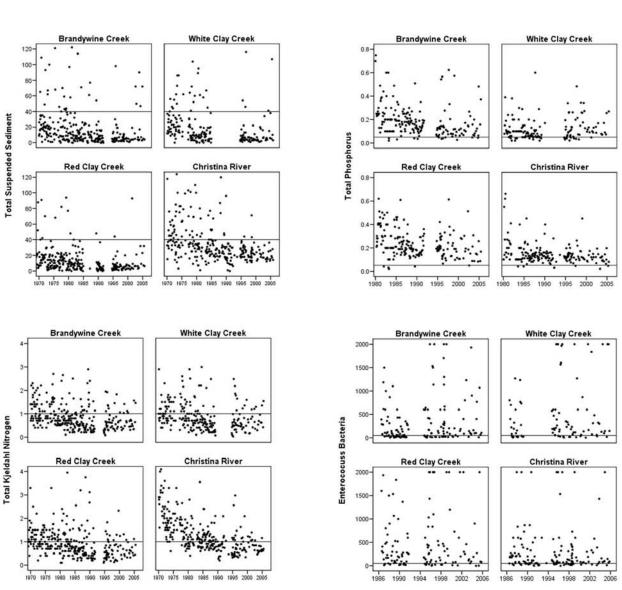
White Clay Creek Wild and Scenic Watershed Management Committee

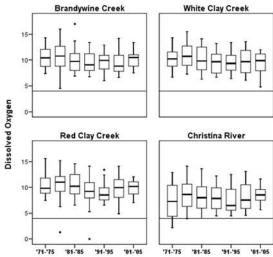


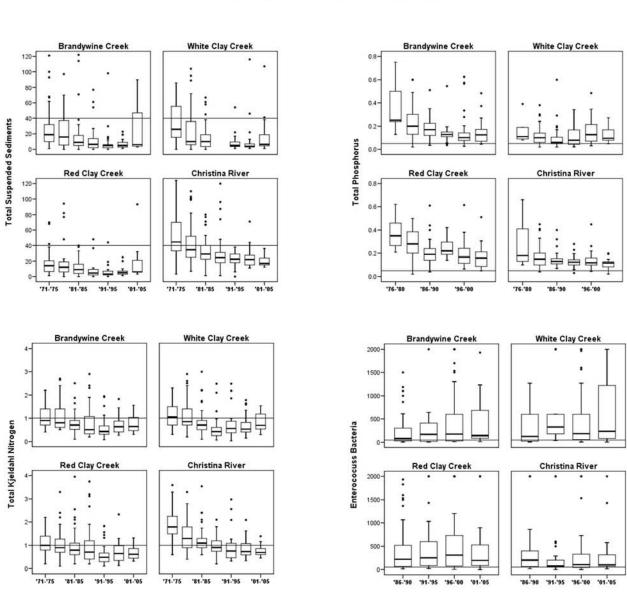


Targete	Christina Basin ed Watershed Initiative Grant Tasks	Required Deliverable	Final Result
Watersh	ed Coordination and Oversight	Continuous	Continuous
	dministration – Financial	Continuous	Continuous
	Grant Administration – Semi-Annual Reporting	8 Reports	8 Reports
1.3	Annual Conference	Conference	Conference
1.4	Final Report		
	GIS Clearinghouse and Website Maintenance	Continuous	Continuous
2.2A (Christina Basin Task Force Meetings	12 Meetings/Conference Calls	7 Meetings/ 16 Conference Calls
2.2B A	Annual Bus Tour	4 Tours	4 Tours
2.2C S	Storm Drain Stenciling	Continuous	Continuous
2.2D (Outreach Publications	Continuous	Continuous
2.2E P	Phase VI Completion Public Event		Public Event
3.1A N	Nutrient Management Control Plans	10 Plans	10 Plans
3.1B N	Nutrient Management Control Systems	7 Systems	7 Systems
3.1C S	Soil Conservation Practices	500 Acres	+725 Acres
	Waterway Diversions	2,000 Feet	2,250 Feet
3.1E V	Water Control Structures	4 Structures	6 Structures
	tream Fencing	1,000 Feet	8025 Feet
	Stream Reforestation	6,000 Feet	9,148 Feet
	martyards and Rain Barrels	150 Rain Barrels	204 Rain Barrels
	DE Stream Bank Restoration/Reforestation	5000 Feet	8,920 Feet
5.1A I	Project Administration	Continuous	Continuous
5.1B F	PA Storm Water Outfall Retrofit	1 Retrofit	1 Retrofit
5.1C F	PA Storm Water Basin Retrofits	2 Retrofits	2 Retrofits
5.2 D	DE Storm Water Wetland Retrofits	6 Retrofits	6 Retrofits
6.1 C	Chester County Monitoring	Annual Data Summary	4 Data Summaries
6.2 N	New Castle County Monitoring	Annual Data Summary	4 Data Summaries









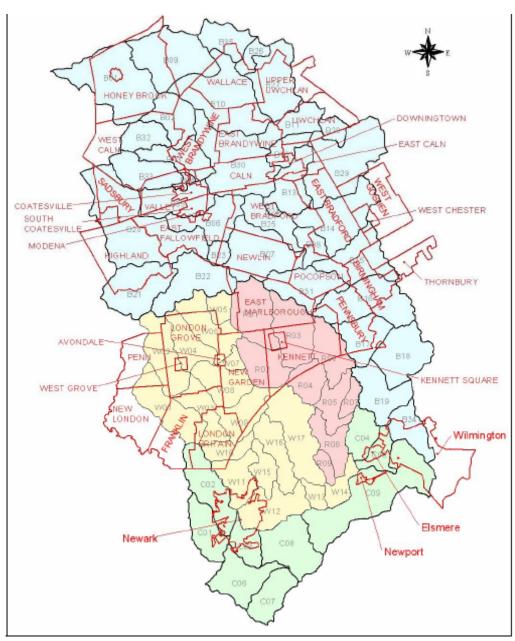
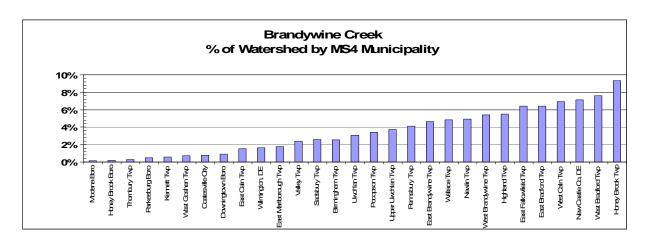
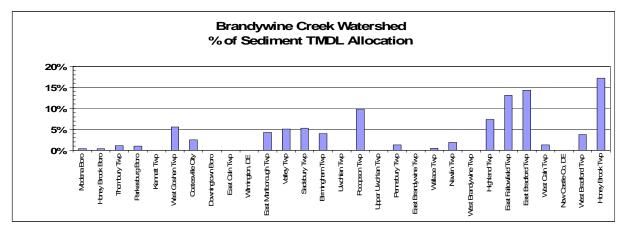
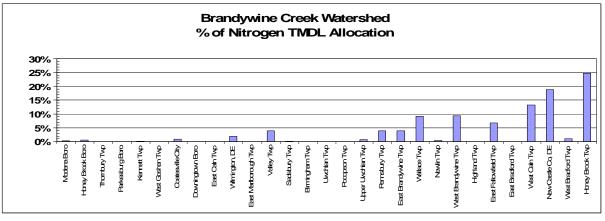
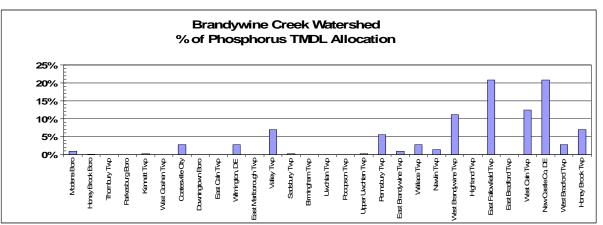


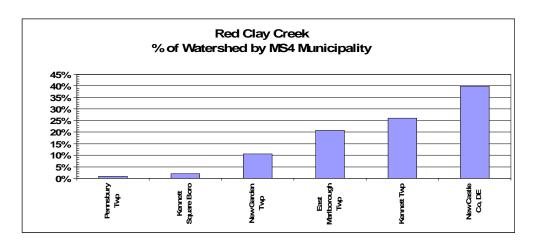
Figure 2-2. Municipalities with MS4 permits in Christina River Basin

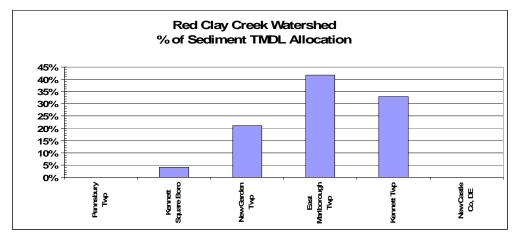


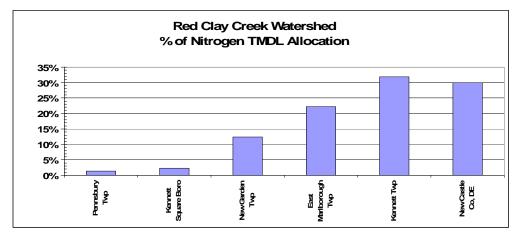


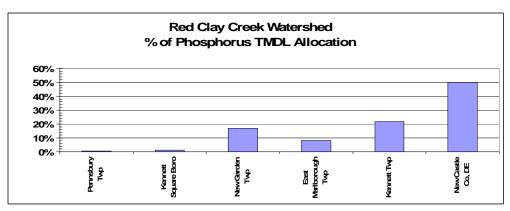


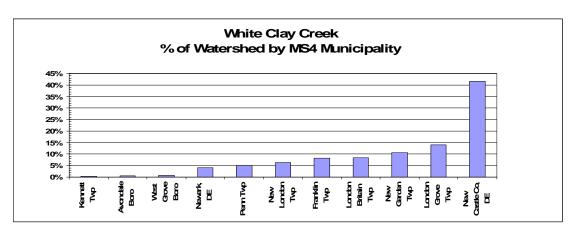


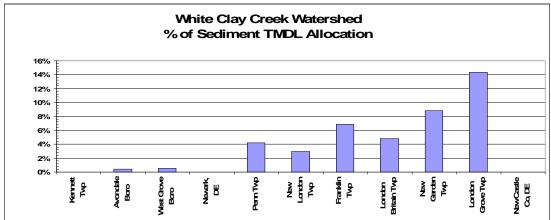


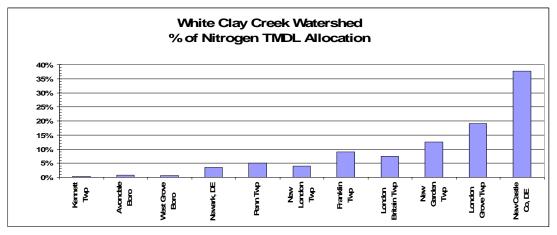


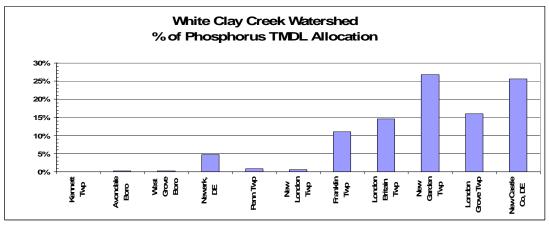


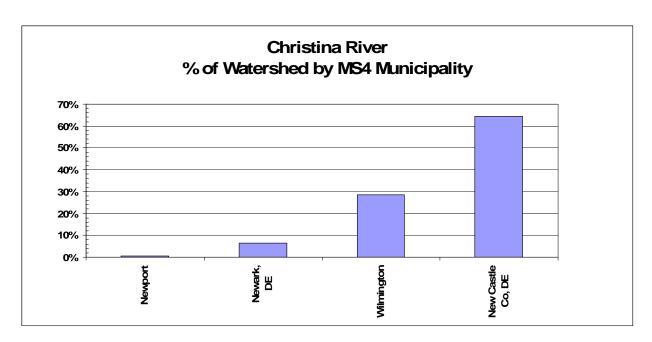


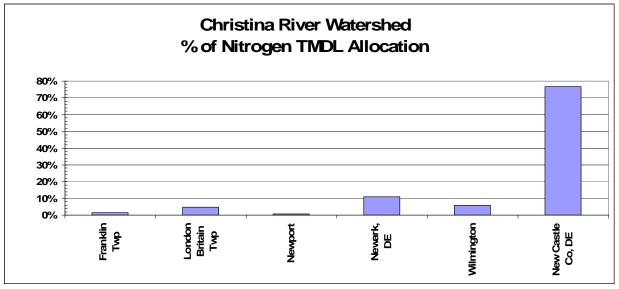


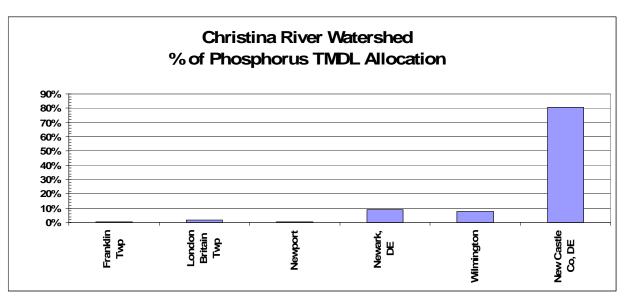


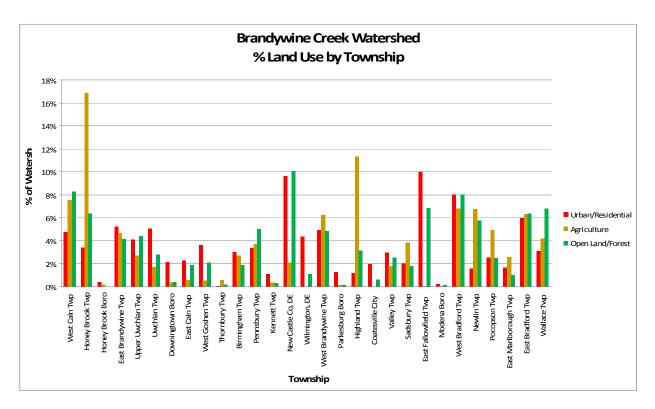


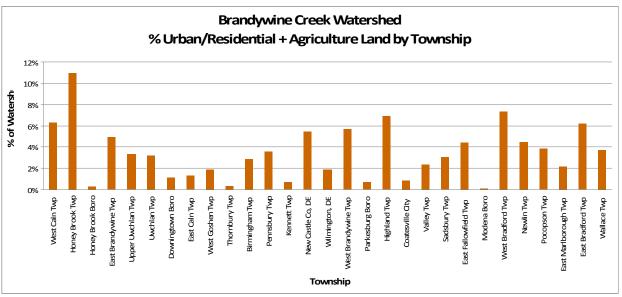


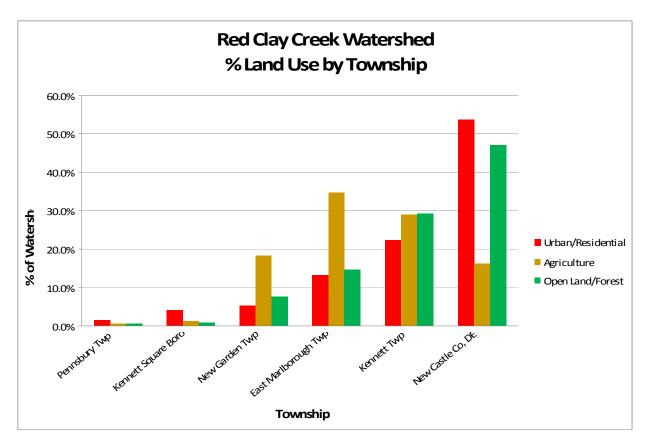


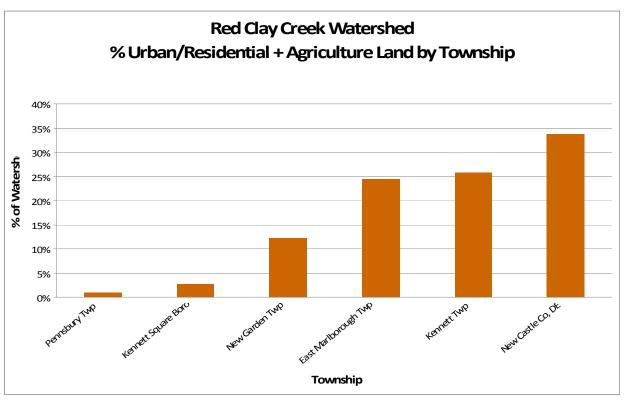


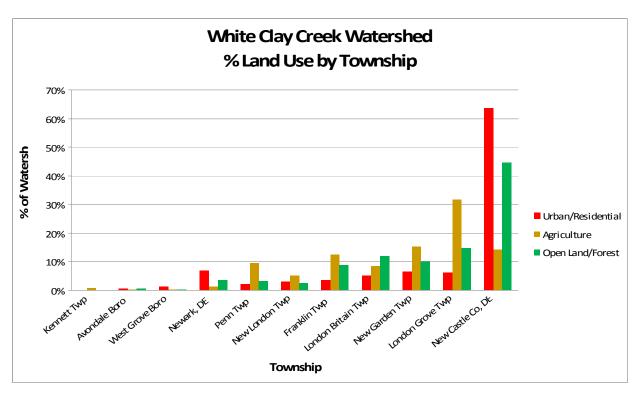


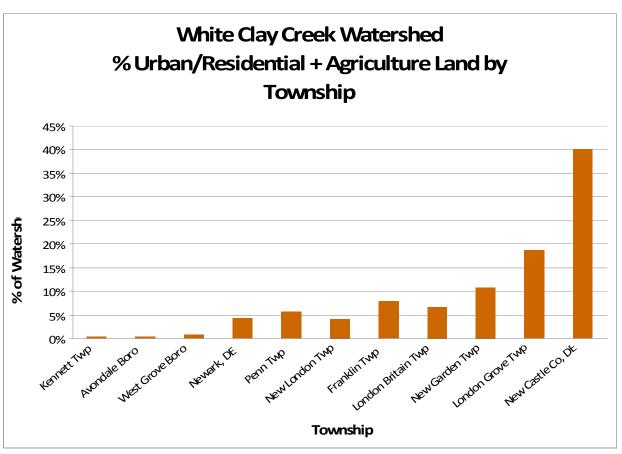


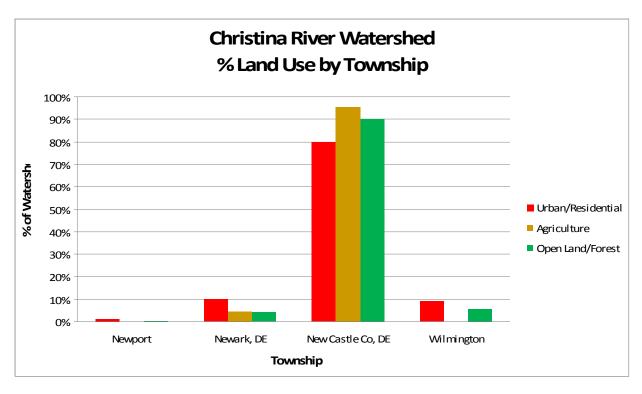


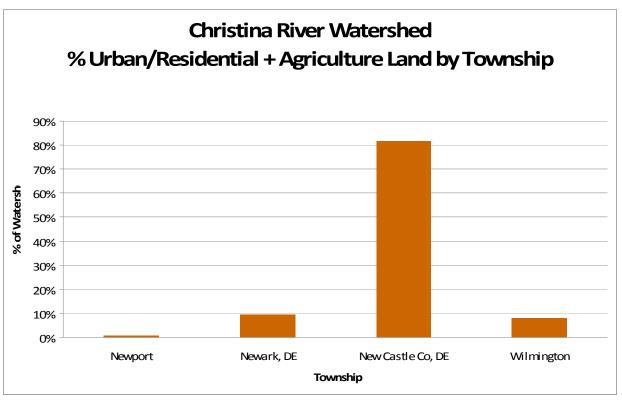












${\mathcal M}_{ ext{EMORANDUM}}$ of ${\mathcal A}_{ ext{GREEMENT}}$

AMONG

The Delaware River Basin Commission, the United States Environmental Protection Agency, the State of Delaware, the State of Pennsylvania, Chester County, the Town of Coatesville, the Town of Downingtown, the Borough of West Chester, New Castle County, the City of Newark, the City of Wilmington, the Delaware Nature Society, the Brandywine Valley Association/Red Clay Valley Association, the Chester County Water Resources Authority, the Chester County Conservation District, and the University of Delaware Institute for Public Administration-Water Resources Agency

REGARDING

Bi-state Integrated Efforts to Meet the National Total Maximum Daily Load Goals Set for the Christina Basin to Meet the Fishable, Swimmable, and Potable Standards by 2015

WHEREAS, the Christina Basin contains 565 square miles of land in its watershed that spans three states, Delaware, Maryland, and Pennsylvania; and,

WHEREAS, the headwaters begin in Pennsylvania and Maryland and flow through the Piedmont hills of northern New Castle County in Delaware to the Delaware River at Wilmington; and,

WHEREAS, the waters in the Christina Basin are the source of public surface water supply for over half million people in the Basin with over 75 percent of the population served in New Castle County and most of the water supply withdrawals in Chester County; and,

WHEREAS, the waters of the Christina Basin provide many recreational, cultural, and ecological opportunities as well as important habitat for wildlife, aquatic life, and plant life; and,

WHEREAS, since 1993 the United States Environmental Protection Agency, the Delaware River Basin Commission, and the two states have worked together and developed an integrated framework for coordination through the Christina Basin Water Quality Management Committee to resolve water quality problems involving the waters of the Christina Basin in Delaware and Pennsylvania; and,

WHEREAS, in 2001 the Christina Basin Water Quality Management Committee, now known as the Christina Basin Clean Water Partnership, received the USEPA's Targeted Watershed Initiative Grant for \$1 million and demonstrated its ability to work collectively to implement over \$1 million in best management practices and education efforts throughout the Basin; and,

WHEREAS, despite the ongoing efforts, and bearing in mind there have been improvements in water quality, the waters of the Christina Basin remain on the Clean Water Act list of impaired waters thereby requiring a total maximum daily load set in April 2005; and,

NOW, THERFORE, we, the undersigned executives representing the municipal, county, state, regional, federal, private, and nonprofit entities agree that we will:

- Work toward a bi-state integrated approach to meet the total maximum daily loads in the Christina Basin in an attempt to remove these waters from the Clean Water Act list of impaired waters.
- Collectively, as well as individually, seek new ideas, aim to use the most cost-effective solutions, and remain committed to the goal of achieving the nutrient, bacteria, and sediment goals set for the waters of the Christina Basin.
- Maintain an open and public-oriented process, with the intent to encourage public participation at all times.
- Carry on the past commitments and efforts of the federal, regional, state, and county agencies, the nonprofit organizations, and other groups.

By this agreement, we formalize the ongoing collaborative, fair, and equitable multi-agency effort to improve the water quality in the Christina Basin among the Delaware River Basin Commission, the United States Environmental Protection Agency, the State of Delaware, the State of Pennsylvania, Chester County, the Town of Coatesville, the Town of Downingtown, the Borough of West Chester, New Castle County, the City of Newark, the City of Wilmington, the Delaware Nature Society, the Brandywine Valley Association/Red Clay Valley Association, the Chester County Water Resources Authority, the Chester County Conservation District, and the University of Delaware Institute for Public Administration-Water Resources Agency. We agree to remain committed to the common goal of a swimmable, fishable, and potable Christina Basin.

SIGNATORIES

Federal	
For the United States	
Environmental Protection Agency	
Regional	
For the Delaware River Basin Commission	
Delaware	
For the State of Delaware	
For New Castle County	
For the University of Delaware's	
Institute for Public Administration-	
Water Resources Agency	
8,	
For the City of Wilmington	
For the City of Newark	

Pennsylvania	
For the State of Pennsylvania	
For Chester County	
For the Chester County Water Resources Authority	
For the Chester County Conservation District	
For the Town of Coatesville	
For the Town of Downingtown	
For the Borough of West Chester	
Nonprofit Entities For the Delaware Nature Society	
For the Brandywine Valley Association/ Red Clay Valley Association	
For the Christina Conservancy	

SUMMARY TABLE OF RECOMMENDED BMPS FROM THE DELAWARE POLLUTION CONTROL STRATEGY AND THE PENNSYLVANIA WATERSHED ACTION PLANS

Recommended BMP	DE	PA	Recommended Implementer(s)
Stormwater			
Complete implementation of High Flow TMDLs		X	USEPA, DRBC, PA DEP, DNREC
Require urban tree canopy.	X		DNREC (Watershed Assessment Section), NCC, municipalities, Delaware Center for Horticulture, developers
Require stormwater BMPs be designed to reduce nutrients according to the TMDLs.	X		DNREC (Division of Water Resources and Division of Soil and Water Conservation)
Limit addition of new impervious cover to less than 20 percent of the watershed above public water supply intakes.	X		Developers, City of Wilmington, City of Newark, NCC
Promote LID in new construction and redevelopment.	X		Developers
Implement comprehensive stormwater management ordinances.	X	X	Local engineers, White Clay Creek Wild and Scenic Management Committee, Christina Basin Clean Water Partnership, RCVA, BVA, City of Wilmington, City of Newark, NCC, CC Planning Agencies, CCWRA, CCCD
Expand the role of RPTAC to create a Christina Basin group responsible for reviewing new development applications.	X		NCC
Implement a stormwater utility.	X		Municipalities, NCC, DNREC
Maintain BMPs.	X		Municipalities, NCC, DNREC
Reduce and manage existing impervious cover.	X		Municipalities, NCC, DNREC
Identify areas where stormwater retrofits would effectively reduce sediment and nutrients.	X		NCC, NC Conservation District
Implement pilot urban stormwater runoff improvement projects within or downstream of developed area to reduce impacts of urban runoff (2 RC, 4 BC, 4 WC)		X	Kennett Square, Kennet, , RCVA, municipality where project is located, CCCD, PA DEP, NCC municipality where project is located, UD IPA-WRA, NCCD, DNREC
Implement suburban runoff retrofit projects to reduce peak rate and/or volume of runoff and reduce nonpoint source pollutant runoff (2 RC, 4 BC, 2 RC).		X	Kennett Square, Kennett Township, RCVA, Chester County municipality where project is located, Chester County Conservation District, PA DEP, NCC municipality where project is located, UD WRA, NCCD, DNREC
Establish an expanded Watershed Watch program throughout the watershed.		X	BVA
Implement NPDES Phase II requirements in regulated PA municipalities		X	PA municipalities, conservation districts, PA DEP

Recommended BMP	DE	PA	Recommended Implementer(s)
Open Space			
Map, inventory, and prioritize existing wooded open space areas.	X		UD IPA-WRA, nonprofit and government organizations in the Basin with existing data
Protect existing wooded/vegetated open space areas.	X		NCC, DNREC (Division of Parks and Recreation), municipalities, private and nonprofit conservancies
Require management plans for community and HOA open space areas.	X		DNREC (Watershed Assessment, Urban Nutrient Management)
Require forested riparian buffers of adequate and proper widths sufficient to reduce or eliminate nonpoint source pollution for all new development abutting all waters of the state—including private/state/county land. Encourage establishing and restoring forested riparian buffers on existing development abutting all waters of the state—including private/state/county land. (PA, specifically first order streams with 15% of streams goal (for new buffers) and protection for 30% of streams (for existing buffers) and an overall priority on establishing buffer networks)	X	X	USDA NRCS, nongovernmental land conservancies, county conservation districts, RCVA, municipalities, county agencies, land conservancies,
Implement stream restoration projects.	X		DNREC (Division of Soil and Water Conservation)
Implement pilot geomorphology based stream restorations for several degraded stream reach to restore instream flow regime and habitats (1 RC, 6BC, 2 WC).		X	Chester County, municipalities, BVA, NCCD, DNREC, CCCD
Acquire/conserve additional open space and retain conservation easements.	X		DNREC (Division of Parks and Recreation), State of Delaware Open Space Council, NCC (Department of Special Services), City of Newark (Department of Parks)
Focus open space land preservation in the drainage areas of first order streams and water supply reservoirs and intakes; wellhead protection zones; woodlands; and floodplains.		X	Nongovernmental land conservancies, land owners, developers, County planning agencies
Reforest watersheds and headwaters.	X		Delaware Department of Agriculture, Delaware Nature Society, NCCD

Recommended BMP	DE	PA	Recommended Implementer(s)
Wastewater			
Require OWTS performance standards, and conduct inspections and	X		DNREC (Division of Water Resources and Groundwater
pump-outs.	Λ		Discharges Section)
Eliminate cesspools and seepage pits.			DNREC (Division of Water Resources and Groundwater
	X		Discharges Section), NCC (Department of Special
			Services)
Remove OWTS through connection to centralized WWTP.	X		NCC (Department of Special Services)
Prohibit new OWTS drainfields within 100 feet of wetlands, tidal			DNREC (Division of Water Resources and Groundwater
waters, perennial streams, perennial ditches, and ponds in-line with	X		Discharges Section), NCC (Department of Special
perennial watercourses.			Services)
Implement City of Wilmington CSO Remediation Plan	X	X	State of Delaware, City of Wilmington, USEPA
Continue sewer repair projects and conduct regular inspections.			NCC (Department of Special Services), City of Newark
	X		(Water and Wastewater Department), City of Wilmington
			(Public Works Department)
Eliminate runoff from and remediate contaminated substance sites.	X	X	DNREC (Division of Air and Water Management),
	Λ	Λ	USEPA, property owners, UD IPA-WRA

Recommended BMP	DE	PA	Recommended Implementer(s)
Agriculture			
Nutrient management plans.	X		USDA-NRCS, NCCD, Delaware Department of Agriculture, PA USDA-NRCS, UD IPA-WRA,
Cover crops.	X		USDA-NRCS, NCCD, Delaware Department of Agriculture, PA USDA-NRCS, UD IPA-WRA,
Pasture stream fencing and cattle crossings.	X	X	USDA-NRCS (PA and DE), NC and CC Conservation Districts, Delaware Department of Agriculture, UD IPA-WRA, agriculture land operators
Grassed filter strips.	X		USDA-NRCS, NCCD, Delaware Department of Agriculture, PA USDA-NRCS, UD IPA-WRA,
Grassed waterways.	X		USDA-NRCS, NCCD, Delaware Department of Agriculture, PA USDA-NRCS, UD IPA-WRA,
Forested riparian buffers.	X	X	USDA-NRCS (PA and DE), NC and CC Conservation Districts, Delaware Department of Agriculture, UD IPA-WRA, agriculture land operators
Pasture and hay planting.	X		USDA-NRCS, NC Conservation District, Delaware Department of Agriculture, PA USDA-NRCS, UD IPA- WRA,
Prepare, update, and implement soil and water conservation plans and practices on all crop farm lands.		X	USDA-NRCS (PA), CC Conservation Districts, Delaware Department of Agriculture, UD IPA-WRA, agriculture land operators
Implement manure management plans and facilities to eliminate runoff from barnyards to streams or infiltration to groundwater and to avoid winter spreading of manure (10 WC, 20 BC, 5 RC)		X	NRCS, NC and CC Conservation Districts, agricultural land operators

Recommended BMP	DE	PA	Recommended Implementer(s)
Education			
Educate Christina Basin stakeholders on nonpoint source pollution and their role in reducing it, specifically targeting behavior change.	X		Nonprofit, private, government entities
Encourage nutrient management plans for turf fields at education facilities.	X		Nonprofit, private, government entities
Encourage golf course managers to decrease nutrient application, stormwater runoff, and erosion.	X		Nonprofit, private, government entities
Educate pet owners on cleaning up pet waste.	X		Nonprofit, private, government entities
Educate homeowners and implement programs for residential stormwater BMPs, BMP maintenance, and nutrient reduction.	X	X	Nonprofit, private, government entities, NC and CC Conservation districts, BVA, UD IPA-WRA
Integrate education into state and local permitting processes.	X		Nonprofit, private, government entities
Encourage corporate environmental stewardship programs.	X		Nonprofit, private, government entities
Coordinate nonprofit organizations throughout the basin.	X		Nonprofit, private, government entities
Support and encourage water conservation and water quality measures to reduce nutrients leaving a site.	X		Nonprofit, private, government entities
Work with organizations to provide education programs on lawn and garden BMPs.	X		Nonprofit, private, government entities
Advise DNREC to research nutrient reductions related to bacteria counts and BMPs.	X		Nonprofit, private, government entities

Recommended BMP	DE	PA	Recommended Implementer(s)
Monitoring			
Establish a Long-Term Water Quality and BMP monitoring program	X		PA DEP, DNREC, USGS, DRBC, CCWRA, NC and CC
to monitor progress and identify problems in the watershed.			Conservation Districts

Recommended BMP	DE	PA	Recommended Implementer(s)
Water Supply/Wastewater Planning and Protection			
Prepare and implement Integrated Water Resources Plans (IWRPs)			Municipalities, county agencies, purveyors
(for Chester County portion of watershed (RC), 3 growth regions		X	
including East Branch Brandywine Creek above Downingtown,		Λ	
Honey Brook, West Branch Brandywine below Coatesville).			
Complete Source Water Assessment underway for surface water		X	PA DEP, DNREC, water suppliers, county agencies, UD
intake, and prepare Source Water Protection Plan (6 in BC)		Λ	IPA-WRA
Complete wellhead protection plans for groundwater based public			Utilities, public water supply well owner, municipality
water supply systems in PA (4 in RC, wells addressed in Rivers		X	where well is located, county agencies, BVA, RCVA
Conservation Plan in BC, 5 in WC)			
Complete wellhead protection plan for Honey Brook Borough Water		X	Honey Brook Borough Water Authority, Honey Brook
Authority		Λ	Township, PA DEP
Develop and implement lake management plan and water quality			Reservoir owners, City of Wilmington
monitoring program (if they do not exist) (for Hoopes Reservoir in		X	
RC, 4 water supply reservoirs in BC)			
Provide groundwater budget information and data to municipalities		X	CCWRA, BVA, RCVA
for use in decision making		Λ	
Protect stream water quality and ground water recharge through			PA DEP, County agencies, BVA, RCVA
conversion of point source discharges of treated effluent to land		X	
application systems.			